Quorn Neighbourhood Plan

LAUNCH OF THEME GROUPS

11 SEPTEMBER 2017

DENNIS MARCHANT - NP ADVISORY COMMITTEE CHAIR GARY KIRK - YOURLOCALE



Contents

- Welcome from Chair
- What is Neighbourhood Planning and what does it involve?
- Progress of Quorn NP
- Theme Group role









Dennis Marchant Chair Quorn NP Advisory Committee



*Your*locale

- Yourlocale NP Consultancy
- Gary Kirk Former CEO of Housing Regeneration Company; Neighbourhood Planning Examiner; Parish Councillor
- Associates:
 - o John Martin Environment
 - Derek Doran Housing
 - Mike Preston Comm. Facilities/Employment
 - Richard Weston Transport
- Currently supporting 25 + NPs
- First 7 passed Examination





What is Neighbourhood Planning?

- Transfer of planning powers to communities
- Part of Localism Agenda
- Simplification current system remote and complex
- Opportunity for local people to shape and determine Planning Policy.
- Involves drafting of detailed policies that form part of decision making process. Statutory basis. Different from a Parish Plan
- Covers issues such as housing; open space; town centre; design; roads; community and heritage assets: infrastructure
- Needs strategic compliance



What does it involve?

- Routinely 18-24 months to complete
- Few prescribed stages:
 - Designation as Qualifying Body
 - Preparing the Plan:
 - × Scope of Plan
 - Consultation Parishioners and stakeholders
 - Developing the detail (Theme Groups). Exploring the issues & considering solutions; Evidence base – socioeconomic; policy conformity;
 - × Writing Policies
 - Pre-Submission consultation
 - Formal publication by local authority further 6 week period
 - o Independent Examination
 - Referendum
 - o Plan 'Made'. Statutory force







Neighbourhood Plan What's happened so far.


March 2006

The Community and Parish Council started working together on the Quorn Village



April 2008

The Quorn Village Design **Statement** accepted by Charnwoo d Borouah



May 2015

15/083b Neighbourhood Plan proposed that the Council agrees to the creation of a neighbourhood plan for Quorn and that the Borough Council be requested to accept it as a designated area. advised that the group currently consisted of nine volunteers. Suggested that the group become a sub-committee of the Council at a later stage. RESOLVED: That the motion be carried.

The Quorn Parish Council decided to have a Neighbour hood Plan

2nd August 2016

The Quorn Parish Council decided to reengage with the Neighbourhoo d Plan process

16/115e Planning Scrutiny Group – Neighbourhood Plan – it was proposed that the Council re-engage with the Borough Council and advertise for community volunteers to join the project team. Planning Scrutiny Group explained that the Planning Scrutiny Group had agreed that Council needed to seek a view about whether there is a commitment to produce a Neighbourhood Plan. **RESOLVED:** That the motion be carried.

14th September 2016

Council Planning Scrutiny Group has preliminary meeting with C'

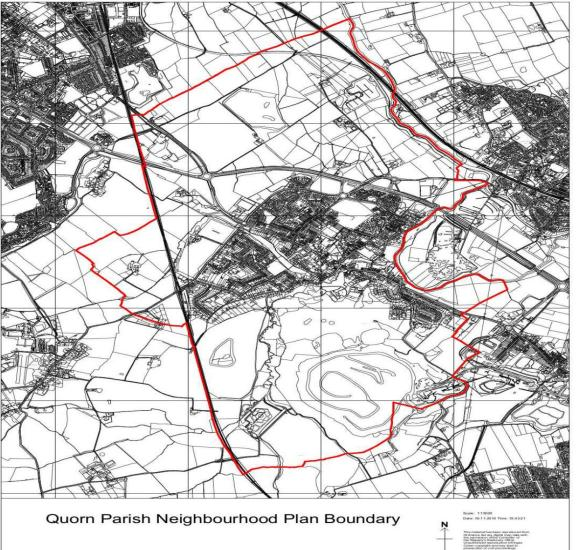
Borou

31st October 2016.

	quorn
The Parish Office	parish Council
64 Leicester Road	parist
64 Deletater	A rolling with
Quorn Leicestershire	
Leicestersit	and a second second
LE12 8BB	- Therease
T: 01509414491 Parish Office	Service Centra
 T: 01509414491 Parish Once W: quorndon.com/parish council/ 	Costomer Service Centre
W. qu	File Ref. For
and the second s	2016
Council	3 1 OCT 7016
Charnwood Borough Council	Passed
	FAO
Loughborough	
Leicesteration	
LE11 2TU	and area'
LE11210 28 th October 2018 Application for designation Under Section 61G of the Town and Country Under Section 61G of the Town and Country Under Section 61G of the Town and Country Under Section 61G of the designal	neighbourhood areas 5 of the
28 ^{er} October 24 Application for designatio Under Section 61G of the Town and County Neighbourhood Planning (General) Regulation Neighbourhood y, hereby formally submits an Neighbourhood y, hereby formally used to designative televant body', hereby formally used Plan.	n as a toop and Regulation the
Application for designation Application for designation Under Section 61G of the Town and Country Neighbourhood Planning General Regulation Neighbourhood Planning authority, for the designation relevant body, hereby formally submitted the local planning authority, for the designation of a Neighbourhood Plan.	Planning Act 19 Parish Council a
Town and Country	ions 2012. Chamwood Boursuant to the
General) Regulation (General) Regulation	application neighbourhood at
Under Section Planning formally submitted	jion or whether a resolved to
Neighbort body, hereby for the plan.	Parish Council, The Parish
relevant planning aughbourhood	at 2018 Quom hourhood and councillors and tation
Application for decision of the Town and Country Planning Art 1940 and Counter Council or Aurilian Council or Aurilia	
property and full country to the proup which a neighbour ance with received and a neighbour and a neighbour and and a neig	
At a meeting seedings tablish a working to d	evelop in account
instigate prends to esta group will planning	Januar
with Quorn residents and practice and procedures. practice and procedures.	ab of Chamwood the east
with clob and process of Quom Panes	the Borough Soar Valles of a rural base
production and the second product and the second process and the sec	
Insure methods and with the parameters of the second internal environg group group and procedures. The key characteristics of Quorn Paristin. The visual environment of the qualities of an unit environment of the qualities o	
a large wated in an The village walks as construction designated a	
Quom tershire, shod Forest, country the use of has been was no us the Lon	
Leices of Charmeren space and scale and istoric	core of 5,177. The weide where s
fringe generous statis ander. The	opulation of open country track a track of
white traditionaugh cast	was then to hunt. Leicester racks crool whi
Quern is a large ituality error. The visitive walks consistent of the error of local contained error where the error of local contained error where the error of local contained error where error of local contained error error where error of local contained error error where error er	
ting to the 1086 becand Beau Loughbor onwarchapelry the inked to its	
According to the 2011 Central According to the 2011 Central Domesday Domesday of the Analysis of Barrowice Social from Longituding and the of the Analos of Barrowice Social from Longituding and the of the Analos of Barrowice Social from Longituding and the of the Analos of Barrowice Social from Longituding and the Cossed media and, including a rotate social from the meatry a Cossed media and, including a rotate social from the the of the Analos of the Analos of the Cost of the Cost of the Cossed media and the Cost of the Cost of the Cost of the now known as Court of the Cost of the Cost of the Cost of the of the Analos of the Cost of the Cost of the Cost of the Cost of the of the Cost of the of the Cost of the of the Cost of the of the Cost of the of the Cost of the of the Cost of the of the Cost of	
Doministry and of Barroluding a wards be slight had 1153 and and retains	
of the Martis land, bridge us and on extens from al granite	
crossed medie Quorn chaltered burch o	built of loss
Barrow as the murch. The oar, it is	
now stained any's chorow-on-ou	
are partholorich at ban	
St other church	
mon	

Quorn Parish Council submitted application to Charnwood **Borough Council**, for the whole of **Quorn Parish to**

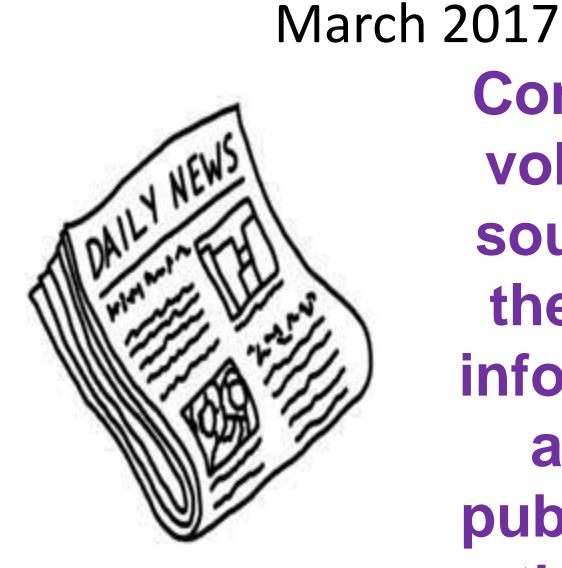
21st December 2016.



The Applicati on was officially approved by Charnwo od

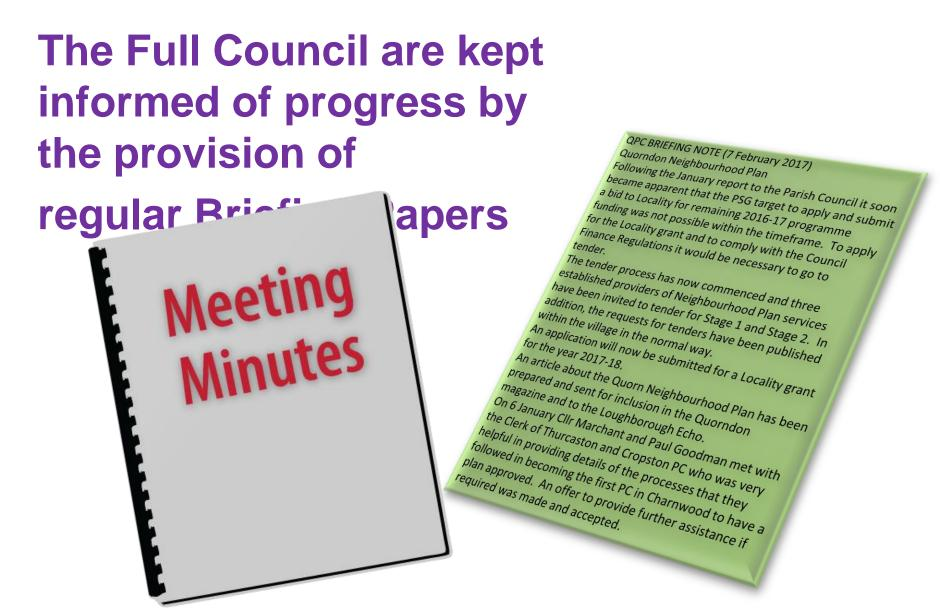
February 2017 **Quorn Parish** Council conducted an open tender process for professional support in developing it's





Community volunteers sought and the village informed via articles published in the local nress and

2016/17



2016/17

Quorn Parish Councillors and Staff attend:

Leicestershire Neighbourhood Planning Networking Events



May Day Event 2017





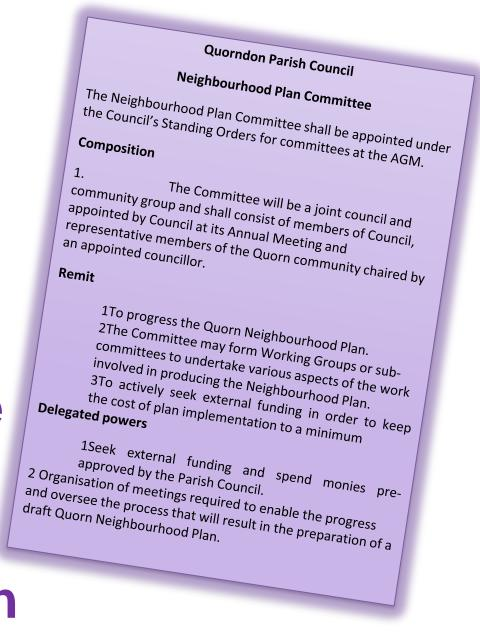
Residents are introduced to the Plan - Positive Response





2 May 2017

The Council accepts a proposal that the Neighbourhood **Plan Committee** become a 'Committee' in accordance with



15th May 2017 Meeting 1

The First 'Neighbourhood Plan Advisory Committee' meeting is set for 15th May at 17:30 in the Village Hall committee room

NPAC is formed

4 volunteer councillors

22 community volunteers

19 June 2017 Meeting 2

• QPC volunteering policy


• Visioning exercise

Funding Update



• Identification of stakeholders

17 July 2017 Meeting 3



- Questionnaire
- Logo
- Vision statement
- Communication
- Open event discussion

14 August 2017 Meeting 4

- Open event preparation
- Plan review and updates



19 August 2017



The

Journey

Continues



What is still to be done?

- Questionnaire to be finalised
- Theme Groups to continue into the New Year
- Evidence gathered, policies written in the spring
- Further consultation spring/summer?
- Submission to Charnwood BC
- Independent Examination
- Referendum

Role of Theme Groups - Gary

- Each Theme Group will tackle a specific theme and its issues over a period of 4 – 6 meetings:
 - o 'brainstorming' the issues involved in the theme;
 - defining the desired community objectives for the theme & barriers to achieving them/solutions and considering evidence;
 - considering options and producing planning policies (with support) which will ensure the community objectives for the theme are achieved;
 - confirming the evidence needed to support the policies.



Environment – John Martin

- Protection of specific sites evidence gathering and prioritising – Local Green Spaces; others?
- Areas of Separation;
- Protection of trees/hedgerows;
- Protection/enhancement of footpaths etc;
- Energy Efficiency measures;
- Flooding;
- Heritage issues;
- Environmental elements of new development.



Housing and Built Environment – Derek Doran

- Tenures, type and size of housing is it the right mix?
- Housing for elderly or for young couples?
- Affordable housing requirements rent/shared ownership?
- Prioritise social housing for local people;
- Number, type, density and location of houses:
- Design. What features are wanted?
- Potential housing sites;
- Limits of Development.



Employment/community facilities Mike Preston

Protection of existing businesses?
Support for new businesses?
Protection of community facilities
Prioritise developer contributions
Broadband?
Farm diversification



Transport – Richard Weston

- Impact on road network?
- Speeding?
- Parking?
- Congestion?
- Traffic management
- Footpaths

Thank you!

Any Questions?

Dennis Marchant Gary Kirk

